LONDON BOROUGH OF HILLINGDON

THE HILLINGDON (ON STREET PARKING PLACES) (UXBRIDGE NORTH PARKING MANAGEMENT SCHEME) ZONES U1, U3, U7, U8, U9 & U10 ORDER 2023 (AMENDMENT) ORDER 2024

THE HILLINGDON (ON STREET PARKING PLACES) (UXBRIDGE SOUTH PARKING MANAGEMENT SCHEME) ZONES U4, U5, U6 & UM ORDER 2022 (AMENDMENT)

ORDER 2024

THE HILLINGDON (ON STREET PARKING PLACES) (WEST DRAYTON) (RESIDENTS) WD ZONES ORDER 2022 (AMENDMENT) ORDER 2024

THE HILLINGDON (ON STREET PARKING PLACES) (HAYES PARKING MANAGEMENT SCHEME) HY ZONES ORDER 2022 (AMENDMENT) ORDER 2024

THE HILLINGDON (ON STREET PARKING PLACES) (ICKENHAM PARKING MANAGEMENT SCHEME) IC ZONES ORDER 2022 (AMENDMENT) ORDER 2024

Hillingdon Council gives notice that it proposes to make these Orders to remove the following sections of permit holder parking places to facilitate the installation of new vehicle crossings:

- i) Remove a section of Zone U1 parking place outside No. 14 Bawtree Road, Uxbridge and replace with 'Monday to Saturday 9am to 5pm' waiting restrictions.
- ii) Remove a section of Zone U5 parking place outside No. 25 Orchard Waye, Uxbridge and replace with 'Monday to Friday 9am to 5pm' waiting restrictions.
- iii) Remove a section of Zone WD6 parking place outside No. 47 Lavender Rise, West Drayton and replace with 'Monday to Friday 9am to 5pm' waiting restrictions.
- iv) Remove the entire of Zone HY2 parking place outside No. 218 Nestles Avenue, Hayes and replace with 'Monday to Friday 9am to 5pm' waiting restrictions.
- v) Remove a section of Zone IC parking place outside No. 22 Willowtree Close, Ickenham and replace with 'Monday to Saturday 9am to 5pm' waiting restrictions.

Copies of the notice of proposals, proposed Orders together with full details, plans and the Council's statement of reasons for the proposal can be sent upon request or viewed online at https://www.hillingdon.gov.uk/improvement-schemes until 29th May 2024. Further information can be obtained by email parkingmanagementschemes@hillingdon.gov.uk . If you wish to comment on, or object to the proposals please write or email by 29th May 2024, stating grounds for objection and your home address to Transport & Projects, Place Directorate, Civic Centre, Uxbridge, Middlesex UB8 1UW quoting reference 3N/04/08/05/24.

Dated this the 8th day of May 2024.

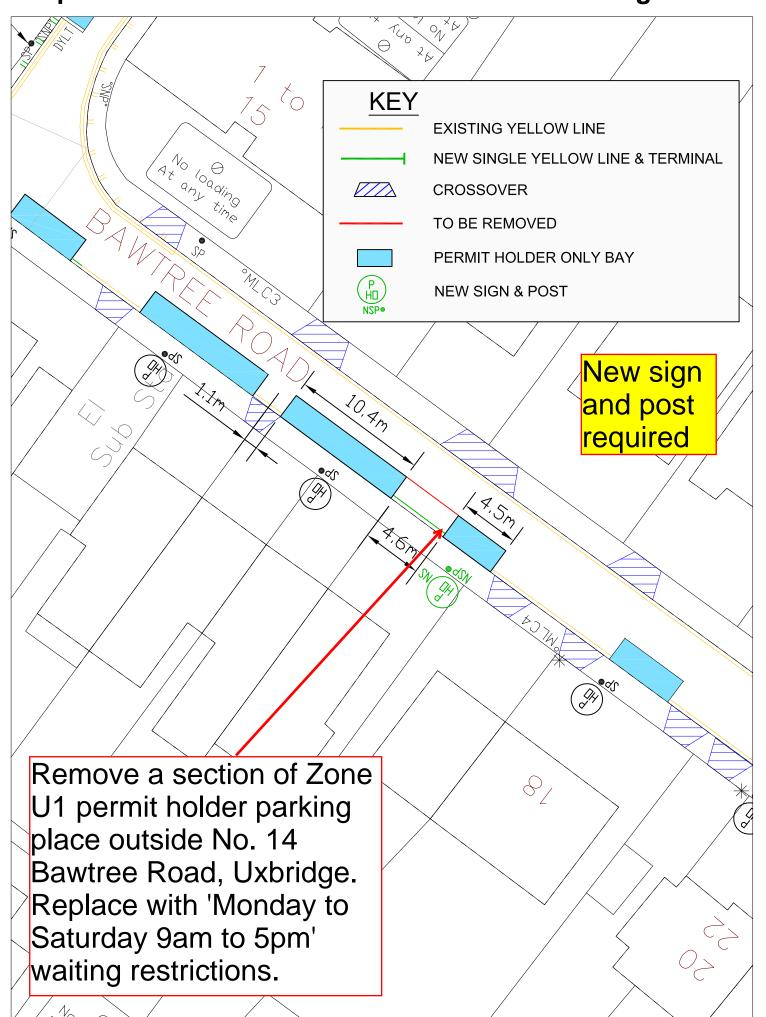
DAVID KNOWLES,

Head of Transport & Town Centre Projects

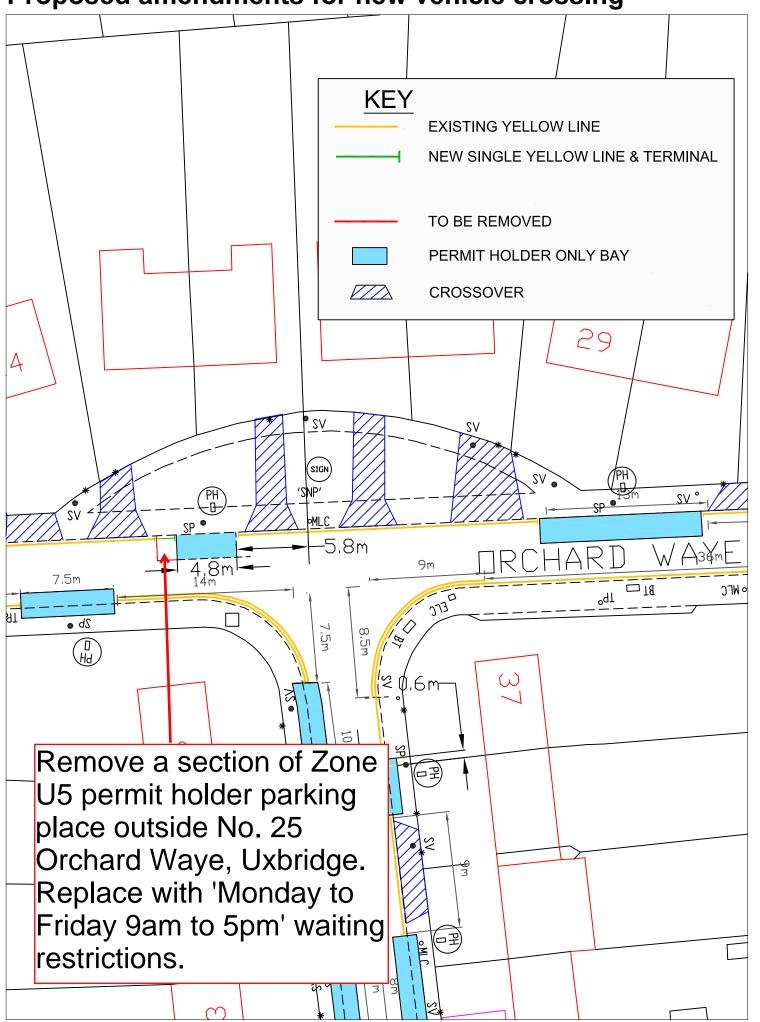
STATEMENT OF REASONS

To facilitate the installation of new or extended vehicle crossings, it proposed to remove sections of permit holder parking places at various locations and replace them with waiting restrictions.

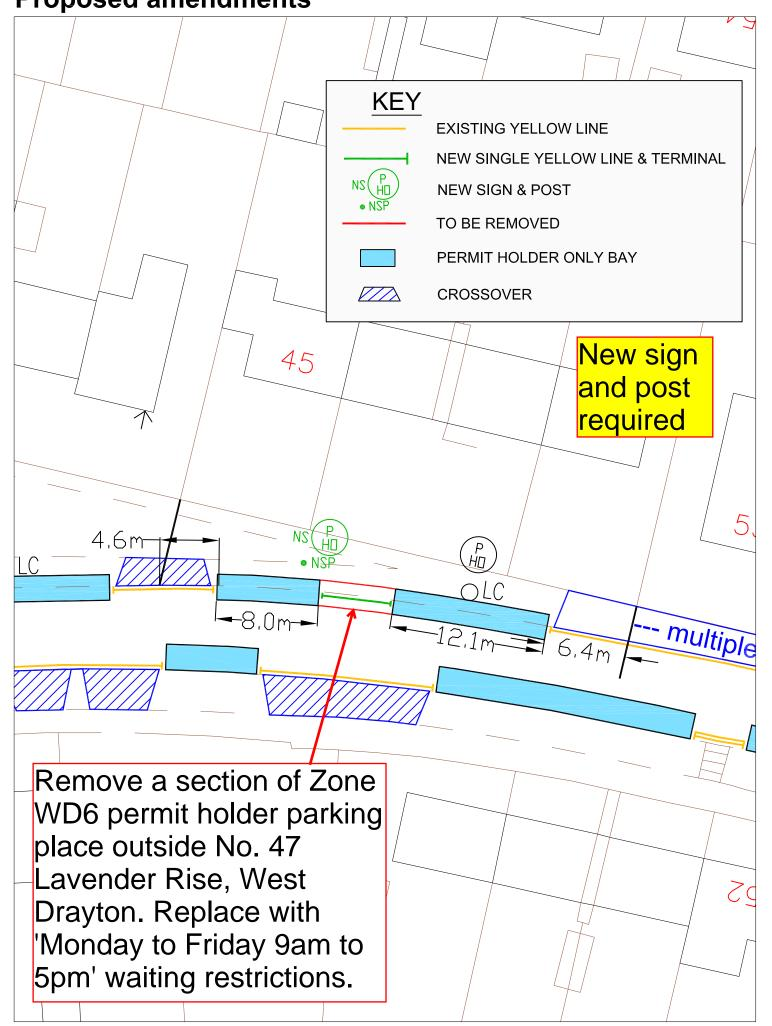
14 Bawtree Road, Uxbridge Proposed amendments for a new vehicle crossing



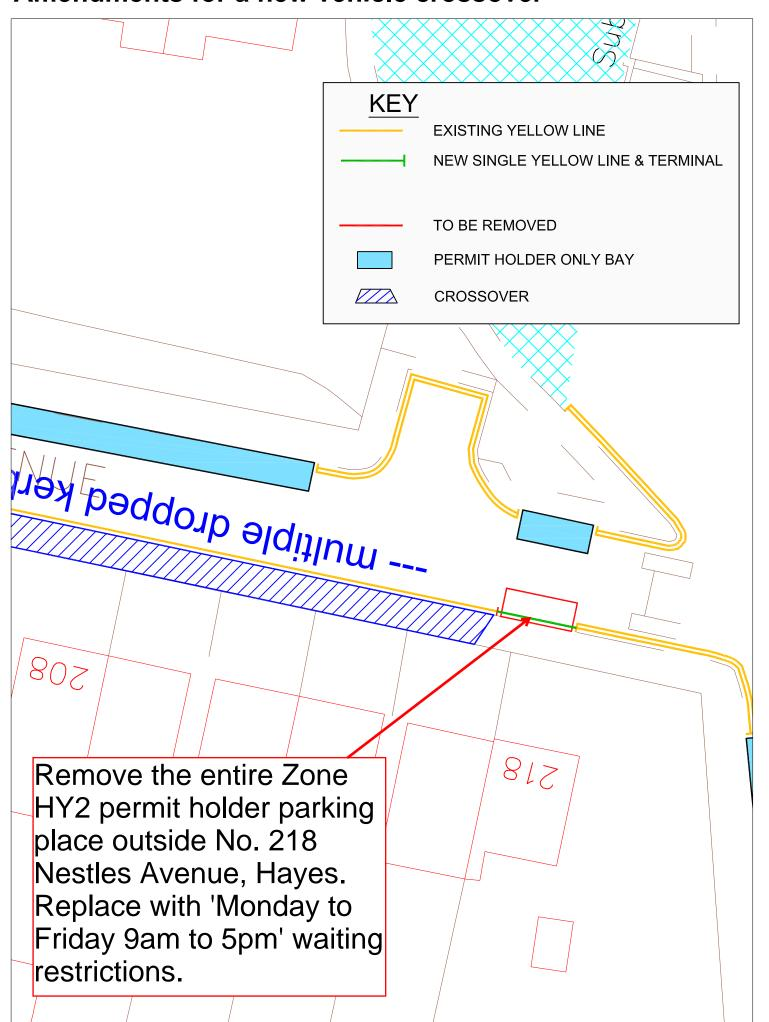
25 Orchard Waye, Uxbridge Proposed amendments for new vehicle crossing



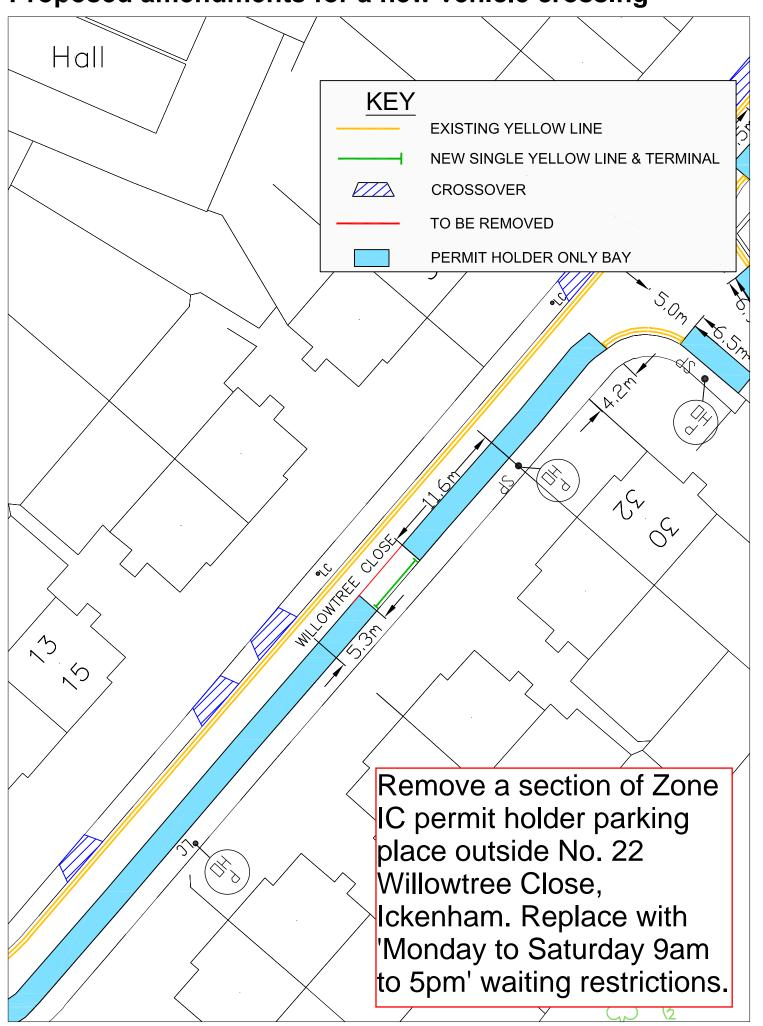
47 Lavender Rise, West Drayton - Proposed amendments



218 Nestles Avenue, Hayes Amendments for a new vehicle crossover



22 Willowtree Close, Ickenham Proposed amendments for a new vehicle crossing





2024 No. XX

The Hillingdon (On Street Parking Places) (Uxbridge North Parking Management Scheme) Zones U1, U3, U7, U8, U9 & U10 Order 2023

(Amendment No. XX) Order 2024

Made on XX

Coming into operation XX

- 1. This Order shall come into operation on the xx and may be cited as The Hillingdon (On Street Parking Places) (Uxbridge North Parking Management Scheme) Zones U1, U3, U7, U8, U9 & U10 Order 2023 (Amendment No. XX) Order 2024.
- 2. Without prejudice to the validity of anything done or to any liability incurred in respect of any act or omission before the coming into operation of this Order as The Hillingdon (On Street Parking Places) (Uxbridge North Parking Management Scheme) Zones U1, U3, U7, U8, U9 & U10 Order 2023⁶ shall have effect as though the parking place numbered 3 in Schedule 1 of that

¹ 1984 c.27

² 1985 c.51

³ 1986 c.27

^{4 1989} c.16

⁵ 1991 c.40

^{6 2023} No. 5

Order was substituted by the parking place numbered the same as set out within Schedule 1 of this Order.

Dated this the xx day of xx

RESIDENT PERMIT HOLDERS PARKING PLACES - ZONE U1

In relation to the parking place referred to in this schedule, the expression "permitted hours," means the period between 'Monday to Saturday 9am to 5pm' inclusive, any such day not being Christmas Day, Good Friday or a Bank Holiday. Parking places in which a vehicle may be left during the permitted hours if it displays a valid Zone U1 permit or visitor voucher or has been granted either a virtual residents permit or virtual visitor voucher. All parking places are 2 metres wide unless otherwise stated.

Parking Place No.	Designated Parking Place
3	BAWTREE ROAD, The southwest side, from a point 2.8 metres northwest of a point in line with the common boundary of Nos. 2a and 4 Bawtree Road to a point 5.8 metres northwest of the southeastern boundary of Nos. 24 and 26 Bawtree Road.



2024 No. XX

The Hillingdon (On Street Parking Places) (Uxbridge South Parking Management Scheme) Zones U4, U5, U6 & UM Order 2022 (Amendment No. XX) Order 2024

Made on XX

Coming into operation XX

- This Order shall come into operation on the xx and may be cited as The Hillingdon (On Street Parking Places) (Uxbridge South Parking Management Scheme) Zones U4, U5, U6 & UM Order 2022 (Amendment No. XX) Order 2024.
- 2. Without prejudice to the validity of anything done or to any liability incurred in respect of any act or omission before the coming into operation of this Order as The Hillingdon (On Street Parking Places) (Uxbridge South Parking Management Scheme) Zones U4, U5, U6 & UM Order 2022⁶ shall have effect as though the parking place numbered 74 in Schedule 2 of that Order was substituted by the parking numbered the same as set out in Schedule 2 of this Order.

¹ 1984 c.27

² 1985 c.51

³ 1986 c.27

^{4 1989} c.16

⁵ 1991 c.40

^{6 2022} No. 33

RESIDENT PERMIT HOLDERS PARKING PLACES - ZONE U5

In relation to the parking place referred to in this schedule, the expression "permitted hours," means the period between 'Monday to Friday 9am to 5pm' inclusive, any such day not being Christmas Day, Good Friday or a Bank Holiday. Parking places in which a vehicle may be left during the permitted hours if it displays a valid Zone U5 permit or visitor voucher or has been granted either a virtual residents permit or virtual visitor voucher. All parking places are 2 metres wide unless otherwise stated.

Parking Place No.	Designated Parking Place
74	ORCHARD WAYE, The east to west arm, the north side, from a point 5.8 metres west of the common boundary of Nos. 26 and 27 Orchard Waye, westwards for a distance of 4.8 metres.



2024 No. XX

The Hillingdon (On Street Parking Places) (West Drayton) (Residents) WD Zones Order 2022 (Amendment No. XX) Order 2024

Made on XX

Coming into operation XX

- This Order shall come into operation on the xx and may be cited as The Hillingdon (On Street Parking Places) (West Drayton) (Residents) WD Zones Order 2022 (Amendment No. XX) Order 2024.
- 2. Without prejudice to the validity of anything done or to any liability incurred in respect of any act or omission before the coming into operation of this Order as The Hillingdon (On Street Parking Places) (West Drayton) (Residents) WD Zones Order 2022⁶ shall have effect as though the parking place numbered 9 in Schedule 7 of that order was substituted by the parking places numbered 9a and 9b in Schedule 7 of this Order.

^{1 1984} c.27

² 1985 c.51

³ 1986 c.27

^{4 1989} c.16

⁵ 1991 c.40

^{6 2022} No. 29

RESIDENT PERMIT HOLDERS PARKING PLACES - ZONE WD6

In relation to the parking place referred to in this schedule, the expression "permitted hours," means the period between 'Monday to Friday 9am to 5pm' inclusive, any such day not being Christmas Day, Good Friday or a Bank Holiday. Parking places in which a vehicle may be left during the permitted hours if it displays a valid Zone WD6 permit or visitor voucher or has been granted either a virtual permit or virtual voucher. All parking places are 2 metres wide unless otherwise stated.

Parking Place No.	Designated Parking Place
9a	LAVENDER RISE, the north side, from a point 6.4 metres west of the common boundary of Nos. 51 and 53 Lavender Rise, westwards for a distance of 12.1 metres. SPECIAL MANNER OF STANDING - Parking permitted with 2 wheels 0.9 metres on the footway within marked bays.
9b	LAVENDER RISE, the north side, from a point 4.6 metres east of the common boundary of Nos. 43 and 45 Lavender Rise, eastwards for a distance of 8 metres. SPECIAL MANNER OF STANDING - Parking permitted with 2 wheels 0.9 metres on the footway within marked bays.



2024 No. XX

The Hillingdon (On Street Parking Places) (Hayes Parking Management Scheme) HY Zones Order 2022 (Amendment No. XX) Order 2024

Made on XX

Coming into operation XX

- This Order shall come into operation on the xx and may be cited as The Hillingdon (On Street Parking Places) (Hayes Parking Management Scheme) HY Zones Order 2022 (Amendment No. XX) Order 2024.
- 2. Without prejudice to the validity of anything done or to any liability incurred in respect of any act or omission before the coming into operation of this Order as The Hillingdon (On Street Parking Places) (Hayes Parking Management Scheme) HY Zones Order 2022⁶ shall have effect as though the parking place numbered 56 in Schedule 3 of that Order was deleted.

^{1 1984} c.27

² 1985 c.51

³ 1986 c.27

^{4 1989} c.16

⁵ 1991 c.40

^{6 2022} No. 43



2024 No. XX

The Hillingdon (On Street Parking Places) (Ickenham Parking Management Scheme) IC Zones Order 2022 (Amendment No. XX) Order 2024

Made on XX

Coming into operation XX

- This Order shall come into operation on the xx and may be cited as The Hillingdon (On Street Parking Places) (Ickenham Parking Management Scheme) IC Zones Order 2022 (Amendment No. XX) Order 2024.
- 2. Without prejudice to the validity of anything done or to any liability incurred in respect of any act or omission before the coming into operation of this Order as The Hillingdon (On Street Parking Places) (Ickenham Parking Management Scheme) IC Zones Order 2022⁶ shall have effect as though the Schedule 2 of that Order was substituted by Schedule 2 of this Order.

¹ 1984 c.27

² 1985 c.51

³ 1986 c.27

^{4 1989} c.16

⁵ 1991 c.40

^{6 2022} No. 28

RESIDENT PERMIT HOLDERS PARKING PLACES - ZONE IC

In relation to the parking place referred to in this schedule, the expression "permitted hours," means the period between 'Monday to Saturday 9am to 5pm' inclusive, any such day not being Christmas Day, Good Friday or a Bank Holiday. Parking places in which a vehicle may be left during the permitted hours if it displays a valid Zone IC permit or visitor voucher or has been granted either a virtual residents permit or virtual visitor voucher. All parking places are 2 metres wide unless otherwise stated.

Parking Place No.	Designated Parking Place
1	WILLOW TREE CLOSE, The southeast side, from a point 15 metres northeast of the north eastern kerbline of Glebe Avenue, to a point 6.9 metres southwest of the south western boundary of Nos. 2 and 4 Willow Tree Close.
2	WILLOW TREE CLOSE, The southeast side, from a point 1.5 metres southwest of the south western boundary of Nos. 2 and 4 Willow Tree Close, to a point 5.3 metres northeast of the common boundary of Nos. 18 & 20 and 24 & 22 Willow Tree Close.
3	WILLOW TREE CLOSE, The southeast side, from a point 11.6 metres southwest of the common boundary of Nos. 26 & 28 and Nos. 30 & 32 Willow Tree Close. to a point 4.2 metres northeast of the northeastern flank wall of Nos. 30 & 32 Willow Tree Close.
4	WILLOW TREE CLOSE, The southeast side, from a point 7.4 metres southwest of the south western flank wall of No. 34 Willow Tree Close, to a point 2 metres southwest of the south western flank wall of No. 34 Willow Tree Close,
5	WILLOW TREE CLOSE, The access road fronting Nos. 30, 32 and 34 Willow Tree Close, the southwest side, from a point 5 metres southeast of the south eastern kerbline of Willow Tree Close, southeastwards for a distance of 6.5 metres.
6	WILLOW TREE CLOSE, the access road fronting Nos. 30, 32 and 34 Willow Tree Close, the northeast side, from a point 5 metres southeast of the south eastern kerbline of Willow Tree Close, southeastwards for a distance of 6.9 metres.